

SIERRA CLUB

SAN GORGONIO

I T		
in i	nie	ICCIIA
	1113	Issue

Chat With the Chair 2
Calendar of Outings, Meetings, Events 3-11
Groups' Excom Election Ballots5
Group News: Mojave & Moreno Valley 6
Group News: Santa Margarita; Sierra Club 2018 Calendars for Sale
Volunteer in Yosemite! 11
Channel Islands Tour; February Chapter Mtg; Sierra Club Membership Application

Membership Meetings

Tuesday, January 9th • 7:30 PM
"Adventures in the West"

Presented by Jim Vanderaa (see write up on Page 1)

Tuesday, February 6th • 7:30 PM "Tejon Ranch: A Biological Treasure"

Presented by Nick Jensen (see write up on Page 12)

Programs are held at the San Bernardino County Museum, 2024 Orange Tree Lane, Redlands

(California St. exit off 10 Fwy)

Palm and Pine

A publication of the San Gorgonio Chapter of the Sierra Club Serving Riverside and San Bernardino Counties

Volume 48 Number 1

Protect America's Environment For our Families . . . For our Future

Jan-Feb 2018

THE RESULTS ARE IN!

By Jono Hildner, San Gorgonio Chapter's Political Chair

ierra Club California has published our Legislative Report Card and the San Gorgonio Chapter has two superstars! Out of 40 California senators, only ten of them scored a perfect 100% and our Sen. Connie Leyva was one of them." Over in the Assembly, there are 80 members. Fourteen scored 100%

and our own Asm. Eloise Gomez Reyes was among them and Asm. Eduardo Garcia just barely missed the cut with 92%. When you get a chance, give them a call or send them a note to let them know how much we appreciate what they are doing for the environment and for environmental justice!

But wait. There's more! We also had four legislative representatives



SENATOR CONNIE LEYVA



ASM ELOISE REYES

who managed to pull off the rather difficult task of scoring perfect zero's on the Report Card. Senators Jean Fuller, Mike Morrell and Jeff Stone, and Assemblymember Jay Obernolte. Remember: Fuller, Stone and Obernolte will all be running for election in 2018 and we have plans for them.

Mostly, we had good news regarding our representation in Sacramento. The success of Eloise Reyes in defeating an "oily Democrat" in AD 47, seemed to

send a message some of so-called "moderate" Democrats and we saw better much environmental votes than we had in the past. Asm. Medina and Asm. Freddie Rodriguez both brought their scores up to 83%

and our newest member, Asm. Sabrina Cervantes, was a disappointment at 50%. Room for improvement, but I think we are getting their attention!

Rounding out the scores of the remainder of our legislative delegation were: Sen. Roth, 58%; Sen. Wilk, 42%; Asm. Mayes, 8%; Asm. Melendez. 9%; Asm. Steinorth, 42%; and Asm. Voepel, 8%.

Continued on Page 2 >>>




"Adventures in the West" Featured at Next Chapter Program

Presented by Jim Vanderaa

im Vanderaa, who has previously been a guest speaker at the San Gorgonio Chapter on his trips to Everest Base Camp, Kilimanjaro, and the volcanoes of Ecuador, returns with stories adventures with his son closer to home. The meeting starts at 7:30 p.m. Tuesday, January 9, 2018, at the San Bernardino County Museum,

2024 Orange Tree Lane, Redlands.

Jim will take us to Great Basin National Park in Nevada and a climb of Mt Wheeler, the solar eclipse in Idaho, to the rim of the Mt St Helens crater, and to the top of Half Dome in Yosemite.





Helping Your Chapter as a Monthly Donor is as Easy as 1-2-3

1. Go to

http://sangorgonio2. sierraclub.org and hit the "Donate" button:

2. Pick your monthly amount

\$3? \$10? \$20? you choose, any amount is appreciated;

3. Hit "submit" for a big **THANK YOU!**

from

San Gorgonio Chapter!



Contact Us . . .

San Gorgonio Chapter Website: http://sangorgonio.sierraclub.org

San Gorgonio Chapter Excom
ChairMary Ann Ruiz
909-815-9379
ruizmaryann@gmail.com
CCL DelegateSteve Farrell951-777-9150
StevenFarrell@sangorgonio.sierraclub.org
SecretaryKim Floyd
760-680-9479
TreasurerLadd Seekins
Cell: 909-800-3911; Home: 909-825-4427
ladd.g.seekins@gmail.com
Conservation ChairKim Floyd
kimffloyd@fastmail.com
Litigation ChairJoan Taylor
Membership Chair Mike Millspaugh
951-653-2068
mmillspaugh@verizon.net
Outings ChairRalph Salisbury
951-686-4141
ralphsalisbury@att.net
Turphsunsoury & attinct
Political ChairJono Hildner
760-861-5365
jono@hildner.com
CNRCC Delegates
George Hague951-924-0816

George Hague	951-924-0816
Kim Floyd	760-680-9479
	Leadership Training:
	ralphsalisbury@att.net
Group Representa	
Big Bear Group:	
-	en Kesler 909-585-1062
	jcricket47@yahoo.com
Los Serranos Gro	•
	Brian Elliott
	brianelli@aol.com
Mojave Group:	
-	n Stueber 760-900-5330
	ntin.stueber@gmail.com
Moreno Valley:	J
•	ge Hague 951-924-0816
San Bernardino M	
	ve Barrie 909-337-0313
	barriemail@mac.com
Tahquitz Group:	
	f Morgan 760-324-8696
Santa Margarita (-
O	m Nelson 951-767-2324
	rraclubsmg@gmail.com
	0 0

	Chapter Conservation Issue Chairs
De	esert Issues – High Desert
	Kim Floyd 760-680-947
	Kimffloyd@fastmail.cor
	Brian Baker 760-242-652
	bb1769@hotmail.cor
	Jenny Wilder 760-345-400
	jensoasis@aol.cor
De	esert Issues – Low Desert
	Joan Taylo
	palmcanyon@mac.cor
	Jeff Morgan 760-324-869
	jckmorgan@aol.cor
	esert – Eagle Mountain
	Jeff Morgan 760-324-869
	jckmorgan@aol.coi
	George Hague 951-924-081
Fo	restry Issues – Mountaintop RD
	East— Ed Wallace 909-584-940
	West— Steve Farrell 951-777-915
	evenFarrell@sangorgonio.sierraclub.or
F۸	orestry Issues – San Jacinto RD
. 0	Joyce Burk 760-220-020
 Fo	orestry Issues – Cleveland NF
	Pam Nelson 951-767-232
	sierraclubsmg@gmail.com
 Fo	orestry Issues – Front Country RD
	Joyce Burk 760-220-020
	ruizmaryann@gmail.co
****	ater Issues.Steve Farrell 951-777-915
vv	
D:	Group Directory
DI	g Bear Group: Chair – Ellen Kesler 909-585-106
J	cricket47@yahoo.com
	Meets 3rd Thursday, Discovery Center
	North Shore, 6:30 p.m.
	www.sierraclub.org/san-gorgonio/big-be
	os Serranos Group:
(Chair – Brian Elliot brianelli@aol.c
Ν	Meets 3rd Tuesday Upland Presbyterian
	Church, Ed Building 7 p.m.
	ojave Group:
	Chair – Susan Stueber 760-900-53
	susanquintin.stueber@gmail.com
	Meets 2nd Wednesday except Jul. & Au
S	Sterling Inn, Regency Room,
1	7738 Francesca, Victorville 7 p.m.
(just north of Bear Valley and Ridgecres
	also contact earthlingwiley2000@yahoo.co
	oreno Valley Group:
(Chair – Michael Millspaugh 951-653-20
	ountains Group:
	Chair – Dave Barrie 909-337-03
	parriemail@mac.com
	Meets 2nd Monday 7:00 p.m.
	Except Aug. & Dec. St Richard's
	Episcopal Church, 28708 Hwy 18, Sky Ford
	nta Margarita Group:
	Chair –Pam Nelson 951-767-23
	sierraclubsmg@gmail.com
	Meets 2 nd Thur., 6:00 p.m. except July &
	August at Temecula Valley Library,
3	August at Temecula Valley Library, 30600 Pauba Road, Temecula



Tahquitz Group:

Chair - Jeff Morgan

Results Are In! . . . Continued from

Expect to see endorsement announcements coming out in the next several months and I urge you to come join us as we work on campaigns to get good environmental candidates elected to office. Our involvement in these campaigns makes a big difference in the outcome and, believe me, the candidates remember who was with them, whether they win or not. It's also fun!

This year, your Political Committee intends to get much more involved in local races for County Supervisor and for City Councils. We've had TERRIBLE representation at those levels and we plan to do something about it. If you have ideas about who should be endorsed locally, contact your Group or contact

me. We want to hear from you. YOU are the Club!!

760-324-8696

The 2017 Legislative Report Card can be found at www.sierraclub.org/california.



ASM Eduardo Garcia

LET'S TURN THE INLAND EMPIRE GREEN!!

Palm and Pine

(ISSN 1090-9974)

USPS 341-430

The Palm and Pine is published bi-monthly

Published by the

Sierra Club

San Gorgonio Chapter

PO Box 5425, Riverside, CA 92517-5425

(951) 684-6203

Periodicals postage paid at Riverside, CA

Member Change of Address

Sierra Club, Change of Address
PO Box 421041, Palm Coast, FL 32142-1041

POSTMASTER: Send address changes to:

Palm and Pine

Sierra Club San Gorgonio Chapter, PO Box 421041, Palm Coast, FL 32142-1041



Editor

Jo Ann Fischer
PO Box 3164, Running Springs, CA 92382
(909) 939-0332

e-mail: mywwuni@charter.net

Outings Calendar Submissions

Ralph Salisbury 2995 Floral Ave, Riverside, CA 92507 (951) 686-4141

e-mail: ralphsalisbury@att.net

Webmaster

Steve Farrell

e-mail: StevenFarrell@sangorgonio.sierraclub.org http://sangorgonio.sierraclub.org

Meetings Calendar Submissions

Ladd Seekins

22418 De Soto St, Grand Terrace, CA 92313-5474

Cell: (909) 800-3911

(909) 825-4427 Weekends & evenings

e-mail: ladd.g.seekins@gmail.com

Submission Information

The *Palm and Pine* is published six times per year January/February, March/April/ May/ June, July/August/ September/October and November/ December. Submit all articles to the Editor by the 5th of the Month prior to issue. Preferred format is electronic mail. The Editor reserves the right to edit all work for reasons of space, clarity or libel. If you wish to have your photos or disks returned, please include a stamped, self-addressed envelope. Outings must be submitted to the appropriate Outings Chair.

Member Change of Address Sierra Club, Change of Address PO Box 421041, Palm Coast, FL 32142-1041 (Be sure to supply Membership number)

Membership Information

There is a membership coupon in this issue and address change information above. For other questions, contact the Sierra Club at (415) 977-5500 or ralphsalisbury@att.net

Calendar of Outings, Meetings, and Other Events

JANUARY-FEBRUARY 2018

The outings calendar is on the Internet at http://sangorgonio.sierraclub.org/

CALENDAR SUBMISSIONS

DEADLINE: Items for the March/ April 2018 Calendar are due by February 1, 2018.

FORMAT items like those below. Send items electronically if possible.

OUTINGS: Send outings writeups to your group or section Outings Chair.

MEETINGS & other events: Send electronically to Ladd Seekins at <ladd.g.seekins@gmail.com>

Check this out . . .



Receive a \$20 CA State Park Pass if you or a relative are at least 62!

The 2018 limited Golden Bear Pass (\$20.00) to most state parks is good from January 1 through December 31, 2018, for those 62 years or older and their spouse. Please tell your older relatives/friends. It can be purchased at Lake Perris as well as most other state parks that you must pay a car entrance fee. Whenever you buy it in 2018 it will be valid until December 31st and then you will need another for 2019. Since many day use passes cost \$10, it will pay for itself very quickly. It is good for everyone in your car and at most state parks. They can refuse you if the park is busy or expected to be busy. State park passes also include the Disabled Discount Pass (\$3.50 Lifetime) and Distinguished Veteran Pass (\$0 Lifetime). The following link provides more information https://www.parks.ca.gov/?page_id=1049.

RECURRING MONTHLY MEETINGS

(LOOK IN CALENDAR FOR DATES)

(1ST MON) 6:00 PMMOUNTAINS GROUP EXCOM MEETING

Alpine Conference Room 27236 Blue Jay Mall on the first Monday of selected months: Feb. 5 Mar. 5 Apr. 2, May 7, Oct. 1, Nov. 5. INFO: DAVE BARRIE, (909) 337-0313.

MOUNTAINS GROUP

(1ST TUE) 7:30 PM SAN GORGONIO CHAPTER MEETING

Note: The January 2018 meeting will be January 9. The museum is closed January 2. Monthly chapter meeting. PROGRAM: See front-page notice. PLACE: San Bernardino County Museum, 2024 Orange Tree Lane, Redlands. DIRECTIONS: Exit I-10 at California St. INFO: LADD SEEKINS ladd.g.seekins@gmail.com. (909) 800-3911. CHAPTER

(1ST THU) LOS SERRANOS GROUP EXCOM MEETING
Odd-numbered months only (Jan, Mar, May, Jul, Sep, & Nov). PLACE: For

meeting time & place, contact BRIAN ELLIOTT, brianelli@aol.com

LOS SERRANOS GROUP

(2ND MON) 7:00 PM MOUNTAINS GROUP MEETING

Monthly program meeting. No meeting in August or December. PLACE: St. Richard's Episcopal Church, 28708 Highway 18, Sky Forest. INFO: DAVE BARRIE, (909) 337-0313.

MOUNTAINS GROUP

(2ND TUE) 7:00 PM CHAPTER CONSERVATION COMMITTEE MEETING

Monthly meeting or conference call. Take part in working on important conservation issues. Please participate: we need your help! INFO: KIM FLOYD, Conservation Chair, kimffloyd@fastmail.fm (760) 249-5385. **CHAPTER**

(2ND WED) 6:30 PM BIG BEAR GROUP EXCOM MEETING
The meeting place rotates. CONTACT: ELLEN KESLER, 909-585-1062, jcricket47@yahoo.com
BIG BEAR GROUP

(2ND WED) 7:00 PM MOJAVE GROUP MEETING
Monthly meeting except for July & August. PLACE: Sterling Inn, Regency
Room, 17738 Francesca, Victorville. (One block north of Bear Valley Rd. on
Ridgecrest.) Enter on Ridgecrest side of the building. INFO: SUSAN STUEBER,
susanquintin.stueber@gmail.com MOJAVE GROUP

(2ND THU) 6:30 PM SANTA MARGARITA GROUP MEETING Monthly meeting except July & August. The public is welcome. Doors open at 6:00 PM, meeting starts at 6:30. PLACE: Temecula Valley Library, 30600 Pauba Road, Temecula. INFO: PAM NELSON (951) 767-2324 sierraclubsmg@gmail.com

SANTA MARGARITA GROUP

(3RD TUE) 7:00 PM LOS SERRANOS GROUP MEETING Monthly except July & August. Please join us for an informative program. PLACE: Goldy B. Lewis Center, Central Park, 11200 Baseline Rd., Rancho Cucamonga. INFO: BRIAN ELLIOTT, brianelli@aol.com

LOS SERRANOS GROUP

(3RD THU) 6:30 PM BIG BEAR GROUP MEETING

Monthly meeting except January, February and December. INFO: For current program information, please visit the Group web site <sierraclub.org/sangorgonio/big-bear>. PLACE: Big Bear Discovery Center, 40971 North Shore Dr. (Hwy. 38), Fawnskin. INFO: ELLEN KESLER, 909-585-1062, jcricket47@ yahoo.com

BIG BEAR GROUP

(4TH TUE) 7:00 PM SAN GORGONIO CHAPTER EXCOM MEETING

Chapter governance meeting. Monthly except for December. PLACE: The meeting is by teleconference. If you wish to participate, contact Mary Ann for instructions. INFO: MARY ANN RUIZ, ruizmaryann@gmail.com, (909) 815-9379.

CHAPTER

GENERAL INFORMATION/

RULES/DISCLAIMERS – All Outings Leaders are Chapter Certified Leaders having appropriate Outings Training Courses, First Aid Courses, and experience for the Outings they lead. Leaders may exclude individuals from participation if they believe they may not be qualified. Non-Sierra Club members may join outings unless otherwise stated in the write-up. All participants agree to abide by the Leader's rules. Participants should CALL THE LEADER AHEAD TO SIGN-UP. Many Outings specify items to be carried by **EACH** participant. Do not attend Outings without the specified items unless you have first discussed it with the leader. Often the **TEN ESSENTIALS** are required. They are: 1) Map 2) Compass 3) Flashlight 4) Knife 5) Windproof/waterproof matches in waterproof case 6) Fire starter 7) First aid kit 8) Extra food and water for emergency use only 9) Extra clothing including rainwear 10) Sun protection including sunscreen/ sunglasses/hat. Carpooling is encouraged, but solely the responsibility of individual participants. The Sierra Club and its leaders may facilitate carpooling, however they will not assign. Drivers should have adequate insurance coverage and their vehicle should have no safety defects. For Sierra Club facilitated carpooling, drivers agree to not consume any alcoholic beverages. It is customary for riders to share expenses with the driver. The above information applies to Sierra Club Outings and Activities only. Non-Sierra Club activities may be listed in a separate location as a courtesy. Please be sure to read the disclaimer that accompanies these activities.

** ADVENTURE PASS SPECIAL NOTICE - Outings occurring in the San Bernardino, Angeles, Cleveland, or Los Padres National Forests may require a Forest Service "Adventure Pass" for each vehicle. The Forest Service designates where the passes are required. Generally, areas that have developed parking and may include toilet facilities, interpretive signs and trash cans require passes and unimproved areas do not require passes. Outings that require passes usually will be preceded by ** in the listings that follow and/or the leader may indicate the need for Adventure Passes. While leaders try to provide accurate information, ultimately it is the vehicle's driver that assumes responsibility to adhere to all rules, regulations, and laws - not the Sierra Club. The permits cost \$30 per year or \$5 per day; however, they may not be obtainable the day of your outing. As a passenger, you are expected to share some of the cost of the daily passes along with a mileage contribution along with the others in the vehicle. Golden Eagle Passports and Golden Age Passports may be used in lieu or the Adventure Pass.

CARPOOLING POLICY - In the interests of facilitating some outings, it is customary that participants make carpooling arrangements. The Sierra Club assumes no liability for carpooling arrangements. Carpooling, ride sharing, or anything similar is strictly a private arrangement among the participants. Participants assume the risks associated with this travel.

LIABILITY WAIVER - To participate on one of the Sierra Club's outings, you will need to sign a liability waiver. If you would like to read a copy of the waiver prior to the outing, please visit the San Gorgonio Chapter website at sangorgonio2.sierraclub.org and click on Disclaimers under the Outings tab.

WEEKLY RECURRING FITNESS ACTIVITIES Please read "LIABILITY WAIVER" preceding these listings

MON 6:00 PMRIVERSIDE MT. RUBIDOUX ONE HOUR FITNESSWIK MEET: Ninth Street entrance to Mt. Rubidoux. INFO: JUDY SMITH 951-369-5117. CHAPTER

DECEMBER 25 – DECEMBER 31

Please read "LIABILITY WAIVER" preceding these listings (Also, refer to Weekly Recurring Outings and Activities)

DEC 29 (FRI) 9:00 AM SB MTS, GREEN VALLEY LAKE HIKE/SNOWSHOE

Join us for a 2-3 mile easy/moderate hike/snowshoe around the Green Valley Lake area of the San Bernardino Mountains. If we have enough snow we will snowshoe. All levels welcome, and no experience is required. MEET in Green Valley Lake across the street from the post office (33271 Green Valley Lake Rd, Green Valley Lake, CA 92341). WEAR layered clothing. BRING snacks and water. LEADER Sandy Ellis, 909-867-7115 (no text), fsellis67@gmail.com Inclement weather will cancel. Please CALL to check on weather conditions. LEADER KARLA

AB MOUNTAINS GROUP

DEC 31 (SUN) 8:30 AM NEW YEAR'S EVE, JOSHUA TREE, WARREN PEAK HIKE

KELLEMS, 909-939-5790 (no text) karlakellems@gmail.com

A 7-mile loop combines easy wash walking in pretty Black Rock Canyon; an occasionally steep trail through the aptly named Panorama Loop; a short, steep, occasionally loose walk-up ascent of Warren Peak; followed by a longer descent on a use trail off the north side of the peak. Vegetation includes some nice larger pinyon, juniper and oak. Starting elevation of 4000 feet with 1100 foot gain. RATED: Moderate MEET: Visitor's Center, 9800 Black Rock Canyon Road, Yucca Valley, CA 92284. No entrance station or fee. We should be back to the trailhead by 3:00 pm. BRING: ten essentials, hiking pole, layers and sun protection, lunch, and 2.5-liters of water RESERVATIONS: Contact LEADER DAVE MELTON at (760) 408-2456 or dmelton61@yahoo.com or CO-LEADER PETER MICHELSEN at petermichelsenor@gmail.com or call 760-333-3103 BIG BEAR GROUP

JANUARY 1 – JANUARY 7

Please read "LIABILITY WAIVER" preceding these listings (Also, refer to Weekly Recurring Outings and Activities)

JAN 3 (WED) 8:30 AM ZANJA PEAK – YUCAIPA HIKE

Five-mile moderate to difficult hike with 1100' elevation gain and great views of surrounding mountains. BRING: water, snack, sunscreen, sturdy shoes. MEET: from Interstate 10 exit north east on Yucaipa Blvd. Proceed 2.9 miles then veer left on Oak Glen Rd. In 1.0 mile turn left into the trailhead parking (opposite Shadow Hills Dr.) Rain cancels. INFO and LEADER: CHRISTINA TORRES (951) 318-7503, cmt.teck@gmail.com. CO-LEADER: EILEEN O'BRIEN

MORENO VALLEY GROUP

HIKE

**JAN 4 (THU) 8:00 AM SUNSET PEAK

This will be a moderate 7-mile round trip hike on a fire road up to the top of Sunset Peak (elevation 5796 ft), with 1300 ft. elevation gain. Great panoramic views in all directions from the peak. Rain cancels. BRING: sturdy boots, water, snack, sunscreen, layer clothing appropriate for the weather. ADVENTURE PASS will be required for parking at the trailhead. Contact John St. MEET: Clair to confirm and for directions to trailhead and carpooling meeting place. LEADER: JOHN ST. CLAIR, 909-983-8501, john@stclairs.us LOS SERRANOS GROUP

JAN 4 (THU) LOS SERRANOS GROUP EXCOM MEETING Odd-numbered months only (Jan, Mar, May, Jul, Sep, & Nov). PLACE: For meeting time & place, contact BRIAN ELLIOTT, brianelli@aol.com

LOS SERRANOS GROUP

**JAN 5 (FRI) 9:00 AM SB MTS, HEAPS PEAK ARBORETUM WALK

Here's your last chance to get the kids out into nature before the end of winter break. Join us for a 1-mile easy walk on the family friendly Sequoia Trail. The interpretive trial is an educational opportunity to learn the names of local plants and animals. MEET: Heaps Peak Arboretum on Highway18. Adventure Pass recommended. WEAR layered clothing and hiking shoes. BRING snacks and water. Inclement weather or poor trail conditions will cancel. LEADER KARLA KELLEMS 909-939-5790 (no text) karlakellems@gmail.com

SB MOUNTAINS GROUP

JAN 6 (SAT) 9:00 AM ARRASTRE FALLS HIKE

This is a FAMILY FRIENDLY beginners hike. Come and learn about riparian areas (A wetter area usually with water present.) This hike is in the northern area of Juniper Flats just south of Apple Valley. This is a short approximately 2-mile hike. The first part is downhill and then after spending some time at Arrastre Falls

we will head back up. RATED: Easy. WEAR: sturdy shoes/hiking boots, and dress in layers. BRING: snack/lunch, sunscreen, camera and binoculars if you have them. MEET: Victor Valley Museum, (11873 Apple Valley Road, Apple Valley 92308) at 9:00 AM. LEADER: SUSAN STUEBER, (760) 900-5330, sstueber16@gmail.com

MOJAVE GROUP

JAN 7 (SUN) 8:30 AM INDIAN CANYONS: FERN CANYON LOOP HIKE

In the Indian Canyons on the south side of Palm Springs, we'll hike along some small oases in the Fern Canyon Wash, then climb out to the Vandeventer Trail on this 6.5-mile loop on the east side of Palm Canyon, which we will parallel or drop into on the way back. Nice views of the Desert Divide and San Jacinto mountains. Entrance fee of \$9 per person, \$7 for seniors. RATED: Easy-Moderate with 1000 ft. gain and loss. MEET: At the Starbucks, 682 S. Palm Canyon Dr., Palm Springs, CA 92264. BRING: ten essentials, layers and sun protection, lunch, 3-liters of water. RESERVATIONS & LEADER: DAVE MELTON, (760) 408-2456, dmelton61@yahoo.com

BIG BEAR GROUP

JANUARY 8 – JANUARY 14

Please read "LIABILITY WAIVER" preceding these listings (Also, refer to Weekly Recurring Outings and Activities)

JAN 8 (MON) 7:00 PM MOUNTAINS GROUP MEETING

Monthly program meeting. No meeting in August or December. PLACE: St. Richard's Episcopal Church, 28708 Highway 18, Sky Forest. INFO: DAVE BARRIE, (909) 337-0313.

MOUNTAINS GROUP

JAN 9 (TUE) 7:00 PMCHAPTER CONSERVATION COMMITTEE MEETING

Monthly meeting or conference call. Take part in working on important conservation issues. Please participate: we need your help! INFO: KIM FLOYD, Conservation Chair, kimffloyd@fastmail.fm (760) 249-5385. **CHAPTER**

JAN 9 (TUE) 7:30 PM SAN GORGONIO CHAPTER MEETING

Note: The January 2018 meeting will be January 9. The museum is closed January 2. Monthly chapter meeting. PROGRAM: See front-page notice. PLACE: San Bernardino County Museum, 2024 Orange Tree Lane, Redlands. DIRECTIONS: Exit I-10 at California St. INFO: LADD SEEKINS ladd.g.seekins@gmail.com. (909) 800-3911. CHAPTER

JAN 10 (WED) 9:00 AM POTATO MOUNTAIN HIKE

Time to "peel" the potato. This moderate, 5-mile R/T jaunt has a 1,200' elevation gain. It starts off in shady Evey Canyon and, after reaching the saddle, there are great vistas of the cities of Upland and Claremont below. BRING: water, sturdy boots, hiking sticks and layered clothing. Rain cancels. Please call to confirm by 5:00 PM JAN 9. LEADER: JEFF WARHOL 909-985-7686, jmwandjjw@ hotmail.com

LOS SERRANOS GROUP

JAN 10 (WED) 6:30 PMBIG BEAR GROUP EXCOM MEETING
The meeting place rotates. CONTACT: ELLEN KESLER, 909-585-1062, jcricket47@yahoo.com

BIG BEAR GROUP

JAN 10 (WED) 7:00 PM MOJAVE GROUP MEETING

Monthly meeting except for July & August. PLACE: Sterling Inn, Regency Room, 17738 Francesca, Victorville. (One block north of Bear Valley Rd. on Ridgecrest.) Enter on Ridgecrest side of the building. INFO: SUSAN STUEBER, susanquintin. stueber@gmail.com

MOJAVE GROUP

JAN 11 (THU) 6:30 PM SANTA MARGARITA GROUP MEETING

Monthly meeting except July & August. The public is welcome. Doors open at 6:00 PM, meeting starts at 6:30. PLACE: Temecula Valley Library, 30600 Pauba Road, Temecula. INFO: PAM NELSON (951) 767-2324 sierraclubsmg@gmail.com

SANTA MARGARITA GROUP

JAN 11 (THU) 9:00 AM HOPALONG CASSIDY TRAIL HIKE

The Hopalong Cassidy Trail is an 8.3-mile moderate hike with an elevation change of 1,345 feet. In places the trail clings to the mountainside while it slices across the escarpment, giving great views of residential enclaves and golf courses in Palm Desert. Rain cancels, BRING: water, lunch/snacks, sturdy boots, hat, sun screen, layer clothing appropriate for the weather. MEET: Contact leader for carpool arrangements from Upland. LEADER: KATHY VIOLA 909-346-9653, kviola826@gmail.com

LOS SERRANOS GROUP



Attention San Gorgonio Chapter Members . . .

After you've read this issue of the *Palm & Pine*, and before you fold it up and place it on the coffee table, look for your Group's 2018 ballot (below), mark your selections, then cut out the ballot and mail it in.

YOUR VOTE IS IMPORTANT . . . IT COUNTS!

Printed Ballot Instructions for ...

Big Bear Group Executive Committee Election

It is time to bring new members into our Executive Committee and we have eager volunteers who wish to participate!

Instructions for voting:

Print your name and address and **SIGN THE OUTSIDE** of the envelope to verify your ballot. If two ballots are enclosed from a Joint Membership, print **BOTH** names and address and have **BOTH MEMBERS SIGN** the outside of the envelope.

Please indicate your vote on this ballot, cut out and mail so it is received by

January 8, 2018.

Big Bear Ballot Big Bear Ballot Please vote for 5 or fewer. Please vote for 5 or fewer. Marv Cira Marv Cira Peg Hitchcock Peg Hitchcock Ellen Kesler Ellen Kesler Peter Michaelson Peter Michaelson Sherry Noone Sherry Noone (First Ballot) (Second Ballot - Joint Member)

Mail your ballot(s) to: Sierra Club Big Bear Group, PO Box 3048, Big Bear Lake, CA 92315



Printed Ballot Instructions for ...

Mojave Group Executive Committee Election

Remember to print your name and address and sign your name on the outside of the envelope so the ballot can be verified. If two ballots from a Joint Membership are enclosed, be sure to print the name and address and sign for both.

David Hansen has been very active in promoting and protecting the Juniper Flats area which is our favorite place to hike in the winter months. He has also supported several issues affecting our desert region including CADIZ and our new National Monuments. He has had several articles printed in the local *Victorville Daily Press* newspaper.

Vesna Lazic Polovin has volunteered her time for over a year on the Mojave Executive Committee. She has been active in tabling at various events for our group. Vesna has also volunteered to help as our Mojave Group membership chair.

Carol Wiley has been an extremely important member of our executive committee acting as our publicity chair. She has been either the chair or vice chair of the Mojave Group for many years. She has supplied continuity to our executive committee's new members.

many years. She has supplied continuity to our	executive committee 3 new members.
L.	Å.
Mojave Ballot Please vote for 3 or fewer.	Mojave Ballot Please vote for 3 or fewer.
David Hansen	David Hansen
Vesna Lazic Polovin	Vesna Lazic Polovin
Carol Wiley	Carol Wiley
Write-in:	Write-in:
78!	<i>δ</i> !
(First Ballot)	(Second Ballot - Joint Member)

Your ballots can be mailed to: Quintin Lake, 17100-B Bear Valley Rd. #237, Victorville, CA 92395 or emailed to Quintin Lake, qlake15@gmail.com You can also vote at our January 10th General Meeting.

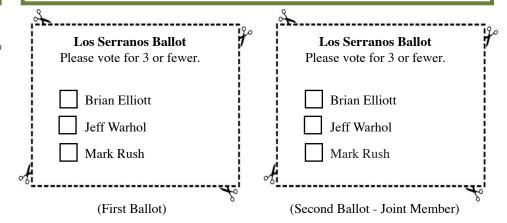
Printed Ballot Instructions for ...

- Los Serranos Group Executive Committee Election
- Tahquitz Group Executive Committee Election
- Santa Margarita Group Executive Committee Election


Remember to print your name and address and sign your name on the outside of the envelope so the ballot can be verified. If two ballots from a Joint Membership are enclosed, be sure to print the name and address and sign for both.

Please indicate your vote on this ballot, cut out and mail so it is received by

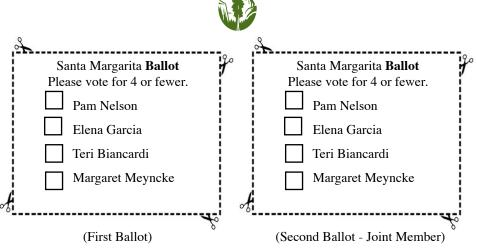
January 24, 2018.



Mail your ballot(s) to: Joe Whyte, 1404 Albright Ave., Upland, CA 91786



Mail your ballot(s) to: Tahquitz Group , Sierra Club, PO Box 4944, Palm Springs, CA 92263




Mail your ballot(s) to: Santa Margarita Group, Sierra Club, C/O Michael H. Momeni 32407 Dahl Drive, Temecula, CA 92592

Mojave Group

By Susan Stueber, Group Chair and Jenny Wilder, Chair of the Friends of Juniper Flats

Juniper Flats and the West Mojave Route Designation

Welcome to the Victor Valley which is surrounded by beautiful mountains and extraordinary desert scenery! Hiking trails in the mountains are well publicized; however, did you ever wonder where to hike in the desert? The West Mojave Desert is managed by the Bureau of Land Management (BLM) and includes the Juniper Flats Area which borders Apple Valley on the south side of the Victor Valley region. This is a "transition" area between the Mojave Desert and the San Bernardino Mountains. Here you may enjoy unique mixes of flora and fauna found in both the desert and mountain regions as well as extensive views.



The Juniper Flats Area is home to an abundance of history including the main dirt road 3N14 (or Coxey Truck Trail) to the old gold mining district in the mountains as well as homesteaded ranches such as Bowen Ranch and Rock Springs Ranch. In the northwest corner, there is an ACEC (Area of Critical Environmental Concern) which was established in the 1980s to help preserve important archaeological and biological resources.

By the time you read this, the BLM may have released for comments their draft Route Designation Plan for the West Mojave. Over the past decade the Friends of Juniper Flats have



worked with the BLM to include designation of hiking/equestrian trails in Juniper Flats. We have the understanding that the draft will include our Hiking Trail Proposal in Alternative 4 (Juniper Flats Hiking Trail Proposal) which means that it is not in the preferred alternative.

the preferred alternative. It is important that your comments promoting hiking trails for this route designation are submitted prior to the BLM deadline. Without your support, we may lose some spectacular trails to motorized use or restoration. Designated hiking trails are needed in special areas such as Juniper Flats to ensure a balance of recreational pursuits, to encourage low impact recreation and for the safety of all visitors. We encourage you to visit our Friends of Juniper Flats web site (Friendsofjuniperflats.org) and look under the hiking tab. When the draft WEMO Route Designation plan is released we will have some helpful tips on how to write comments. We also have a blog site (Friends of Juniper Flats Wordpress Blog), where you can enter your email address and click on the "follow" button to receive an email when a new blog is posted. Please also leave us a note!

In addition to supporting our proposal for Juniper Flats, you may consider supporting hiking trails in other areas such as Bell Mountain, the Fairview Mountains, and the Granite Mountains in the Victor Valley and the Middle Knob Region north of Hwy 58. Designation of hiking trails is a rather new concept for the BLM, but they must hear from you if that is to change.

Moreno Valley Group

By Ann Turner McKibben, Secretary

he Moreno Valley Group outings leaders Christina Torres, Eileen O'Brien & Beatriz Vindiola have some fun hikes planned for this winter. First up is a hike on January 3 at Zanja Peak; on January 14 there is hike planned at Chino Hills State Park. If you are reading our article in December, there are hikes scheduled for December 16 and December 20, too. Please check out the details on our web page: http://sangorgonio2.sierraclub.org/groups/moreno_valley

Ironwood Village Project (IVP): While the private development proposal is postponed indefinitely, this area is expected to be under attack again with the upcoming General Plan Update. Stay tuned for updates on both fronts.

Moreno Valley Logistics Center (MVLC): The project includes a 1.3 million square foot warehouse across the street from an established neighborhood, presenting concerns related to air quality, noise and traffic. The developer wants to reduce the required minimum setback from 300 feet to just 100 feet. The project was unanimously approved by the city planning commission in July 2017. The city council hearing has been continued to January 16, 2018. Comments may still be submitted to the planner, Julia Descoteaux at juliad@moval.org The environmental documents can be found at the city's web page: http://www.moreno-valley.ca.us/cdd/documents/about-projects.html

World Logistics Center (WLC): A coalition of environmental groups including San Bernardino Valley Audubon Society, Center for Biological Diversity, and Sierra Club are represented by Earthjustice in two separate challenges at the Superior Court and the Appeals Court. Our California Environmental Quality Act (CEQA) challenge will be heard in the Superior Court in January 2018. Our Superior Court loss in the challenge to the initiatives has been appealed in hopes of blocking two Moreno Valley city initiatives which may allow the city to circumvent state environmental laws in analyzing the environmental impacts of the WLC project.

Villages of Lakeview (VOL): The final environmental document for development of up to 11,350 houses on the southern border of the San Jacinto Wildlife Area was released in August 2017. The Riverside County Planning Commission has recommended approval of an alternative allowing 8,725 units. The Board of Supervisors heard public comments on November 14 and December 5. While we would love to have a responsible decision from the Board denying this ill-advised project, we have been working with the Center for Biological Diversity in the event it is necessary to litigate this project again.

Donations Needed: Your donations are essential to our continued efforts to challenge the latest version of the Villages of Lakeview project and to continue our World Logistics Center litigation. Make checks out to the "Sierra Club" with the notation of either WLC and/or VOL and send to: Sierra Club—Moreno Valley Group, P.O. Box 1325, Moreno Valley, CA 92556-1325. Thank you.

The Riverside County General Plan Update (GPA 960): Some of our concerns include impacts on greenhouse gases, agricultural lands, the San Jacinto Wildlife Area's at-risk species as well as the sprawl-promoting nature of the plan. A separate lawsuit was filed on the Housing Element (HE) because it has similar problems. Settlement talks have resolved portions of the General Plan suit related to greenhouse gas issues and the Housing Element suit. We believe the settlement will protect the environment and strengthen the County's Climate Action Plan. We will be in court in 2018 on the remaining aspects of our General Plan Update litigation.

Mid County Parkway (MCP): The six-lane MCP between the cities of San Jacinto and Perris would facilitate a project like the Villages of Lakeview. While we lost in the first rounds in both federal and state court, the Center for Biological Diversity has filed appeals on both decisions on behalf of the Sierra Club and other groups.

Lake Perris State Recreation Area: The 2018 Limited Use Golden Bear Pass (\$20.00) to most state parks is good from January 1 through December 31 for those 62 years or older and can be purchased at Lake Perris; it is good for everyone in your car. State park passes also include the Disabled Discount Pass and Distinguished Veteran Pass. For information on hours, visitors fees, and passes, please check: http://www.parks.ca.gov/?page_id=651





Santa Margarita Group

By Michael H. Momeni, PhD - Environmental Nuclear Scientist

Temecula's proposed ALTAIR Development

The wildlife corridor is the region at the upper-central section of this photo between the upper dirt road and the Interstate 15. Development site is located to the right of AMPM





ALTAIR development site

Temecula City Planning Commission recommended adoption of the Altair final documents. We are continuing meetings with agencies, non-profits, city staff and developer. This housing tract proposal of at least 1750 units on the west side of I-15 will be positioned between the hillside and adjacent the housing west of Old Town. In addition, a Western Bypass will run along the upside of the development. There are several problems with this kind of housing density on this strip of land. Increased traffic (over 3000 more cars), air quality, aesthetics of our valley and impacts on the wildlife corridors and last wildlife crossing at I-15 are a few. We will be voicing our opposition to the proposal at the City Council Meeting on December 12, 2017. Please contribute to our wildlife crossing and

corridor fund. We need to prepare for possible litigation. Make your checks out to "Sierra Club SMG" and add "Wildlife corridors and crossings" in the memo line, then mail to George McMackin, 40335 Garrison Dr., Temecula, CA 92591.

Workshop: Regional Commuter Electric Train, East Ontario to San Diego via Temecula Valley

Transportation workshop on October 25 was the first step for creating a regional commuter train via Temecula valley. The proceedings of this workshop are posted at the following link: https://sites.google.com/view/commuter-train-via-temecula/home
The following topics were presented:

- Michael H. Momeni, Welcome and Introduction, the Workshop Organizer
- Temecula Infrastructure Development, Matt Rahn, Mayor Pro Tem, City of Temecula;
- Riverside Transit Agency, Eric Ustation, Government Affairs Manager;
- Geotechnical consideration for the development,
 John Rogers, P.F., FASCE Los Angeles Section President
 - John Rogers, P.E., F.ASCE Los Angeles Section President;
- The Next Generation Rail Study and the Countywide Long Range Transportation Plan, John Standiford, Multi-Modal Service, Deputy Executive Director of Riverside County Transportation Commission (RCTC);
- Los Angeles-San Bernardino Inter-County Transit and Rail Planning Study, Stephen G. Fox, Project Manager, SCAG;
- High-Speed Rail Development from Ontario to San Diego,
 Michelle Boehm Southern California Regional Director, California High-Speed
 Rail Authority.

A follow-up workshop has been contemplated to be during the October 2018.

Monthly Presentation

Maria Serrano, the wildlife photographer and career school teacher was the speaker for November 2017. Her presentation showed her passion for Nature with intriguing wildlife photographs and instructive methodology.

Eco-friendly Fair



October 4th, Pam and Caren attended the annual Thompson Middle School Eco-Fair. We were one of the many "stations" that the 7th graders visited during the 5-hour session in the school gymnasium.

Skyview Park

Santa Margarita Group members Caren Hanson and Elena Garcia staffed a table with Sierra Club information at the dedication of Skyview Park in Temecula on October 21st. This park is family-friendly and was attractively xeriscape landscaped using drought-tolerant plants. The park shows expansive views of fields and hills of the northeastern portion of Temecula.

The other activities of our group during this period are:


- October 14th some of our members attended and helped with Gordon Pratt's Annual Native Plant Sale at his acreage in Anza was another fun success. Customers were pleased with his butterfly-specific plants and amazing views. We thank Gordon and Cissy for their generous donation to our Group from the proceeds of the plant sales.
- November 4th: Pam Nelson and Caren Hanson attended the annual Family Workshop Day at the Santa Rosa Plateau. Again Caren's interactive environmental games were a success. Earth Club students from Murrieta Vista High School and students from Mt San Jacinto Community College helped the many families enjoy the games.
- Our Outreach committee met at the Vail Lake Resort to plan the Holiday party and 10th Anniversary meeting (January. 11, 2018). Our annual Holiday Party at the Vail Lake Resort (December 10th).

SIERRA CLUB 2018 CALENDARS

Sierra Club 2018 Wilderness Wall Calendar

Spiral bound,month-by-month format, featuring 12 majestic North American landscapes.





******* 2018

Order Form

Save up to 30% off the list price. Support local conservation efforts.

Titles may be combined for quantity pricing.

Title 1-4 price 5-9 price 10+ price Quantity Price Total
Wilderness Wall Calendar \$14.95 \$13.50 \$12.50 ______ ____

* One calendar: \$7.00 • Two to six calendars: \$7.00 for the first calendar and Shipping*

"One calendar: \$7.00 • Two to six calendars: \$7.00 for the first calendar and Shipping*

.50¢ for each additional calendar; seven to ten calendars: \$10.00 for the order.

Over ten calendars: Contact Ladd for a freight quote; 909-800-3911, or ladd.g.seekins@gmail.com

Make checks payable to Sierra Club and mail this coupon to:		
Sierra Club Calendars, PO Box 5425, Riverside, CA 92517-5425	Total	
(Cost includes all applicable sales taxes computed to the nearest mil)		_

Name_____Phone

Address _____ City, State, Zip code _____

Continued on Page 8 >>>

Santa Margarita Group . . . Continued from Page 7

- Santa Margarita Group will continue supporting the Santa Margarita Ecological Reserve (SMER) improvements, education and hiking program, and events. This Reserve is becoming a destination for high school classes, Boys & Girls Club, and educators from the area.
- Murrieta Creek Regional Trail team (City representatives from Temecula, Murrieta, Wildomar and Lake Elsinore will meet on December 5th to finalize the Trail sign-graphics. We will display the app, Easy2hike, for Trail-users on the Trail signs. The original team includes volunteers from Wildomar, Kathy Bundy, and Gary Andres.
- Our January 11, 2018 general meeting will be a 10th Anniversary celebration for Santa Margarita Group. Our founders and members will celebrate the day when the Group was formed in order to fight the local quarry proposal. Chapter leaders will describe the goals and current issues at the Chapter level.



Calendar . . . Continued from Page 4

JAN 12 (FRI) 9:00 AM

SB MTS, GREEN VALLEY LAKE SNOW SHOE

Join us on a 1-2-mile easy snowshoe excursion. Green Valley Lake has some of the best snow in our local mountains. No experience is necessary – it's not difficult to learn – just another form of hiking. We have a couple of extra pairs of snowshoes on reserve for those who want to try it out but don't have any, so contact the leader ahead of time to reserve them. MEET in Green Valley Lake at the end of Green Valley Lake Road. WEAR layered snow clothing and boots. BRING snacks and water. CALL leader to check on weather conditions. Not enough snow or inclement weather will cancel. LEADER SANDY ELLIS, 909-867-7115 (no text), fsellis67@gmail.com. CO-LEADER Karla Kellems 760-405-4311 (text OK) karlakellems@gmail.com.

JAN 13 (SAT) 8:00 AM CR&HT SEG 1: BLACK ROCK TO COVINGTON HIKE

For the second year we will offer a patch program for the four segments of the California Riding & Hiking Trail within Joshua Tree. This 7.6-mile first segment is intended to be a key exchange hike to minimize driving on dirt roads. One group starts at Black Rock Canyon, weaving eastward through low pinyon pine scrubland to a wide sandy wash. A 1,000' uphill climb takes us to the highpoint at 5,130', then it's two mostly downhill miles along large Joshua trees to the Upper Covington Flats trailhead. Other group hikes in reverse. RATED: Moderate. MEET: Visitor's Center, 9800 Black Rock Canyon Road, Yucca Valley, CA 92284. BRING: ten essentials, layers & sun protection, lunch, 2½-liters water. RESERVATIONS: Contact LEADER DAVE MELTON, (760) 408-2456, dmelton61@yahoo.com or CO-LEADER LJ FOSTER, eljayeffhiker@yahoo.com **BIG BEAR GROUP**

JAN 13 (SAT) 9:00 AM MOJAVE RIVER WALK HIKE

This is an easy 5-mile hike along the banks of the Mojave River. The outing starts close to Deep Creek Road and heads towards the Deep Creek Dam. Great views along the route make this trip quite special. BRING water, a snack, wear suitable footwear and layered clothing. MEET at the Victor Valley Museum, Apple Valley Road, Apple Valley by 9am. LEADER: NORMAN BOSSOM 760-912-3725 coachnorm@yahoo.com

MOJAVE GROUP

JAN 14 (SUN) 9:30 AM CHINO HILLS STATE PARK – RIMCREST

Moderate hike along a ridgeline and Telegraph Canyon to Four Corners where we break. The hardy will continue 1 mile up San Juan Hill for excellent views and back to Four Corners. Total 8 miles, 1,200' gain (including San Juan Hill). MEET: From the Riverside area, take the 91 freeway to Yorba Linda Blvd. Go northwest on Yorba Linda Blvd. for 2.4 miles, and turn right on Village Center. Go a mile and turn left on Fairmont. Go 0.3 miles and turn right on Rim Crest. Park on NE side, note parking warnings. BRING: water, a snack, and sturdy shoes. Rain within 48 hours cancels. INFO & LEADER: RESERVATIONS: by Jan 13 by 8 p.m. to LEADER CHRISTINA TORRES (951) 318-7503, cmt.teck@gmail.com.

MORENO VALLEY GROUP

JANUARY 15 – JANUARY 21 Please read "LIABILITY WAIVER" preceding these listings (Also, refer to Weekly Recurring Outings and Activities)

(Also, refer to Weekly Recurring Outings and Activities)

JAN 16 (TUE) 7:00 PM LOS SERRANOS GROUP MEETING
Monthly except July & August. Please join us for an informative program. PLACE:
Goldy B. Lewis Center, Central Park, 11200 Baseline Rd., Rancho Cucamonga.
INFO: BRIAN ELLIOTT, brianelli@aol.com LOS SERRANOS GROUP

JAN 17 (WED) 7:30 AM SIERRA MADRE LOOP HIKE

We will hike 3 miles up Bailey Canyon gaining 2300 feet to Jones Peak (elev. 3400'). After lunch we'll take Lost Canyon trail down 1 mile to connect with the Mt Wilson Trail, stopping at First Water, then continuing 4.5 miles, ending

at Mt Wilson Trail Park. This will complete an 8.5-mile loop, requiring a short car shuttle. Rain cancels. BRING: water, lunch/snacks, sturdy boots, hat, sun screen, layer clothing appropriate for the weather. MEET: Contact leader for carpool arrangements from Upland. LEADER: KATHY VIOLA 909-346-9653, kviola826@gmail.com

LOS SERRANOS GROUP

JAN 20 (SAT) 8:00 AM CR&HT SEG #2: COVINGTON TO JUNIPER FLATS HIKE

This is segment two of the California Riding & Hiking Trail patch program. This is a key exchange hike requiring a park entry fee. We hike 11.3 miles in the most remote section of the CR&HT with an elevation change of 2660' beginning either at Upper Covington Flats heading east or Juniper Flats heading west. We'll cross a desert plateau and a panoramic ridge; view unique rock formations; hike past Quail Mountain, the tallest in the park; and hike through a Joshua Tree and juniper forest in Lost Horse Valley. RATED: Moderate. MEET: At the Joshua Tree Visitor Center, 6554 Park Blvd, Joshua Tree 92252. BRING: the ten essentials, layered clothing, sun protection, lunch, 3-liters of water. RESERVATIONS: Contact LEADER DAVE NEUMANN, 208-892-3001, idmtman@gmail.com or CO-LEADER DAVE MELTON, 760-408-2456, dmelton61@yahoo.com

BIG BEAR GROUP

JAN 20 (SAT) 9:00 AM JUNIPER FLATS TO OAK GLEN HIKE

This easy 4-mile hike through Juniper Flats to the Oak Glen area has wonderful views of rock formations. It also has a very interesting mining history. There are old mines and a small town where the gold was extracted. The hike is rated as easy. BRING water, a snack, suitable footwear and layered clothing. MEET at the Victor Valley Museum, Apple Valley Road, Apple Valley by 9am. LEADER: NORMAN BOSSOM 760-912-3725, coachnorm@yahoo.com

MOJAVE GROUP

JANUARY 22 – JANUARY 28 Please read "LIABILITY WAIVER" preceding these listings (Also, refer to Weekly Recurring Outings and Activities)

(Also, refer to Weekly Recurring Outings and Activities)

JAN 23 (TUE) 7:00 PM SAN GORGONIO CHAPTER EXCOM MEETING

Chapter governance meeting. Monthly except for December. PLACE: The meeting is by teleconference. If you wish to participate, contact Mary Ann for instructions. INFO: MARY ANN RUIZ, ruizmaryann@gmail.com, (909) 815-9379.

CHAPTER

JAN 26 (FRI) 9:00 AM SB MTS, GREEN VALLEY LAKE SNOW SHOE

Join us on a 1-2-mile easy snowshoe excursion. Green Valley Lake has some of the best snow in our local mountains. No experience is necessary – it's not difficult to learn – just another form of hiking. We have a couple of extra pairs of snowshoes on reserve for those who want to try it out but don't have any, so contact the leader ahead of time to reserve them. MEET in Green Valley Lake at the end of Green Valley Lake Road. WEAR layered snow clothing and boots. BRING snacks and water. CALL to check on weather conditions. Not enough snow or inclement weather will cancel. LEADER SANDY ELLIS, 909-867-7115 (no text), fsellis67@gmail.com. CO-LEADER KARLA KELLEMS 760-405-4311 (text OK), karlakellems@gmail.com

JAN 27 (SAT) 8:00 AM JOSHUATREE: QUEEN MINE & EAGLE CLIFFS HIKE

Pass mining claims and interesting terrain on this moderately-paced 4-mile (plus off-trail exploring) round trip hike. Rugged climbing to the Eagle Cliff miner's cabin and occasionally faint trail with very sketchy footing. Good photos! Hike repeated on Wed, February 21. RATED: Moderate. 500 feet elevation gain/loss overall. MEET: Visitor Center, 6554 Park Boulevard, Joshua Tree CA 92252 for carpool with dirt road segment. BRING: Water & snacks for 3-4 hours' hiking, trekking poles, wind/sun protection (hat, sunscreen, protective clothing), your personal first aid & No Trace toilet supplies. WEATHER: Desert winter days can be warm or cold; check forecast prior to the hike. Extreme wind, rain, or snow cancels. LIMITED to 8 participants. RESERVATIONS: Email LEADER LJ FOSTER, eljayeffhiker@yahoo.com or leave message at (951) 845-9440 (voice only).

JAN 27 (SAT) 9:00 AM CALCITE MINE HIKE

Join me on a minimum 4-mile easy/moderate hike with about 600' of gain/loss. We will travel through an amazing slot canyon. The upper slot on the way up and the lower slot on our way back. At the mine area, a plateau with spectacular rock formations and great views of the Salton Sea, hikers will have time to explore the area. This could add a mile or more to the hiking distance. The hike requires climbing over boulders and a steep climb out of the slot canyon. There is little shade so bring sun protection. Rain cancels. WEAR good slip resistant hiking shoes, BRING water and lunch. DIRECTIONS: From Borrego Springs travel east on S22 to mile marker 38, park in dirt lot on north side of road. For detailed directions, questions or to register for the hike contact LEADER BOB AUDIBERT, bob.takeahike1@gmail. com, (951)302-1059.

SANTA MARGARITA GROUP

GARITA GROUP

Continued on Page 9 > > >

JAN 27 (SAT) 9:00 AM ROUND MOUNTAIN

HIKE

This easy 4/5-mile hike through Juniper Flats takes us to Round Mountain. We all might not climb the mountain as it very difficult. Some can walk around the base to take in the views of the San Bernardino Mountains. BRING water, a snack, suitable footwear and layered clothing. MEET: Victor Valley Museum, Apple Valley Road, Apple Valley by 9am. LEADER: NORMAN BOSSOM 760-912-3725, coachnorm@yahoo.com

MOJAVE GROUP

JAN 27 (SAT) 9:30 AM THOUSAND PALMS OASIS HIKE exploratory approx. 4-5 mi. easy/moderate hike. Possibility for picnic in shaded area afterwards. BRING: water, sturdy shoes, sunscreen, snack/lunch. MEET: 10 Fwy east exit at Bob Hope/Ramon, turn left on Ramon Rd for 4.8 mi, then left on Thousand Palms Canyon Road for 2 mi. to Visitor Center. Rain cancels. RSVP by Jan 26 by 8 p.m. to LEADER: CHRISTINA TORRES (951) 318-7503, cmt. teck@gmail.com. CO-LEADER: BEATRIZ VINDIOLA.

MORENO VALLEY GROUP

JANUARY 29 – FEBRUARY 4 Please read "LIABILITY WAIVER" preceding these listings (Also, refer to Weekly Recurring Outings and Activities)

JAN 30 (TUE) 9:00 AM TERRI PEAK HIKE
Difficult 5-mile round trip hike up Terri Peak, overlooking Lake Perris with 1000
ft. elevation gain. BRING: water, snack and sturdy shoes. Rain cancels. MEET:
from 60 Fwy exit at Moreno Beach Drive, go south for 3.4 mi., then turn left on
Via del Lago. Park in the dirt area on right side just past the housing tract, do not
enter Lake Perris SRA. INFO & LEADER EILEEN O'BRIEN (951) 616-9739

MORENO VALLEY GROUP

FEB 1 (THU) 9:00 AM ORCHARD CAMP HIKE

Join us on this strenuous hike starting from Sierra Madre via the Mt. Wilson Trail. We will climb 2000 feet in 4.5 miles to the site of this historic camp and home to one of the oldest & largest canyon oak trees, estimated to be 1500 years old. We will return the same way: a 9-mile round trip hike. Rain cancels. MEET: Contact leader to confirm & for directions to trailhead or carpool place in Upland. LEADER: KATHY VIOLA, 909-346-9653, kviola826@gmail.com

LOS SERRANOS GROUP

FEB 2 (FRI) 9:00 AM SB MTS, GREEN VALLEY LAKE SNOW SHOE

Join us on a 1-2-mile easy snowshoe excursion in honor of Groundhog Day. Will Phil see his shadow or not? Come on out and see! Green Valley Lake has some of the best snow in our local mountains. No experience is necessary – it's not difficult to learn – just another form of hiking. We have a couple of extra pairs of snowshoes on reserve for those who want to try it out but don't have any, so contact the leader ahead of time to reserve them. CALL to check on weather conditions. Not enough snow or inclement weather will cancel.MEET in Green Valley Lake at the end of Green Valley Lake Road. WEAR layered snow clothing and boots. BRING snacks and water. LEADER: SANDY ELLIS, 909-867-7115 (no text), fsellis67@gmail.com. CO-LEADER: KARLA KELLEMS, 760-405-4311 (text OK) karlakellems@gmail.com

FEB 3 (SAT) 9:00 AM BONITA VISTA HIKE

This is a family friendly beginners hike. It is easily accessible. It starts in south Apple Valley at the end of a paved road. As the name implies there are beautiful views from the top. This trail head has an interpretive sign and is the beginning of several different hiking possibilities. This hike is approximately 2-miles, with uphill at the beginning and downhill at the end. RATED: Easy. WEAR: sturdy shoes/hiking boots, and dress in layers. BRING: snack/lunch, sunscreen, camera and binoculars if you have them. MEET: Victor Valley Museum, 11873 Apple Valley Road, Apple Valley 92308 at 9:00 AM. LEADER: SUSAN STUEBER, (760) 900-5330, sstueber16@gmail.com

MOJAVE GROUP

FEB 4 (SUN) 8:00 AM JOSHUA TREE CR&HT SEGMENT #4 HIKE

California Riding and Hiking Trail Segment #4 will precede Segment #3. Segment #4, Twin Tanks to North Entrance Station, is the easiest and least remote segment; we descend 1100 ft. in 7.3 miles, generally paralleling Pinto Basin Road. At the start of the hike, we pass along Belle Mountain and various rock formations including Bulls Eye Rock with its large hole; thereafter the trail is mostly in a wash. This is a shuttle-hike; all driving will be on paved roads. RATED: Easy. MEET: Oasis Visitor Center, 74485 National Park Dr., Twentynine Palms 92277. BRING: ten essentials, layers and sun protection, snack, and 2½-liters of water. RESERVATIONS: Contact LEADER DAVE MELTON, (760) 408-2456, dmelton61@yahoo.com or CO-LEADER LJ FOSTER, eljayeffhiker@yahoo.com, (951) 845-9440.

FEB 4 (SUN) 3:00 PM TWO TREES TRAIL HIKE

Moderate to difficult 3-mile hike up Two Trees Trail from Riverside with 1,000-foot elevation gain. BRING: water, flashlight, and sturdy shoes. MEET: from 215/60fwy in Riverside exit Blaine St/3rd St. and drive east 2 miles. Turn left on Belvedere and right on Two Trees to trailhead parking. Rain cancels. INFO & LEADER: CHRISTINA TORRES, (951) 318-7503, cmt.teck@gmail.com. CO-LEADER: BEATRIZ VINDIOLA

MORENO VALLEY GROUP

FEBRUARY 5 – FEBRUARY 11

Please read "LIABILITY WAIVER" preceding these listings (Also, refer to Weekly Recurring Outings and Activities)

FEB 5 (MON) 6:00 PM MOUNTAINS GROUP EXCOM MEETING
Alpine Conference Room 27236 Blue Jay Mall on the first Monday of selected
months: Feb. 5 Mar. 5 Apr. 2, May 7, Oct. 1, Nov. 5. INFO: DAVE BARRIE,
(909) 337-0313.

MOUNTAINS GROUP

FEB 6 (TUE) 7:30 PM SAN GORGONIO CHAPTER MEETING Monthly chapter meeting. PROGRAM: See front-page notice. PLACE: San Bernardino County Museum, 2024 Orange Tree Lane, Redlands. DIRECTIONS: Exit I-10 at California St. INFO: LADD SEEKINS ladd.g.seekins@gmail.com. (909) 800-3911. CHAPTER

FEB 8 (THU) 6:30 PM SANTA MARGARITA GROUP MEETING

Monthly meeting except July & August. The public is welcome. Doors open at 6:00 PM, meeting starts at 6:30. PLACE: Temecula Valley Library, 30600 Pauba Road, Temecula. INFO: PAM NELSON (951) 767-2324 sierraclubsmg@gmail.com

SANTA MARGARITA GROUP

FEB 8-11 (THU-SUN) MOJAVE NATIONAL PRESERVE CAR CAMP

Camping, hiking, restoration, and conservation, this car camp has it all! Take this rewarding opportunity to join the Sierra Club CA/NV Desert Committee and the National Park Service for a 1-day restoration project in the preserve. Participate in joint CA/NV Desert Committee meetings with the Wilderness Committee to discuss conservation concerns affecting our deserts and wilderness. Hikes and outings ranging from easy to moderate will also be offered in lieu of the meetings. CALL to RSVP and for details. LEADER: KARLA KELLEMS, 760-405-4311 (text OK), karlakellems@gmail.com

SB MOUNTAINS GROUP

FEB 9 (FRI) 8:45 AM MOJAVE NATIONAL PRESERVE RESTORATION

Join the California/Nevada Desert Committee and the National Park Service for a restoration project in the Mojave National Preserve on February 9, one day before the Desert Committee meeting on Saturday and Sunday. We will gather on Friday at 8:45 am, work through the afternoon, and adjourn in time to reach Shoshone for the dinner hour. Our primary task will be to remove "culturally planted species" (tamarisk, fan palm, sunflowers) at the Desert Studies Center, Zzyzx. Don't miss this annual, pre-Shoshone service opportunity. Contact leader for project details, directions, camping options, and to RSVP. LEADER: SID SILLIMAN gssilliman@cpp.edu CNRCC DESERT COMMITTEE

FEB 10 (SAT) 9:00 AM COTTONWOOD SPRINGS HIKE

This 4 to 5-mile hike through the Juniper Flats area with lovely views across the area. There is a little uphill but the outing is rated as easy. BRING water, a snack, suitable footwear and layered clothing. MEET: Victor Valley Museum, Apple Valley Road, Apple Valley by 9am. LEADER: NORMAN BOSSOM, coachnorm@yahoo.com

MOJAVE GROUP

**FEB 11 (SUN) 8:00 AM SITTON PEAK HIKE

The Sitton Peak Trail offers endless views of Cleveland National Forest. From the peak, at 3,273 feet, you get views of Mt. San Jacinto, San Gorgonio, and Santiago Peak. Just off the Ortega Highway (74) near Lake Elsinore. We'll hike 10 to 11 miles in and out, taking 5 hours. RATED: Moderate. A challenging experience with 2150 ft. elevation gain. MEET: Ortega Oaks Candy Store at 34950 Ortega Hwy, Lake Elsinore, CA 92530. BRING: 10 essentials, 2-3 liters of water depending on weather, sunscreen, hiking boots, hat, poles, and a lunch to enjoy at the peak. Need Adventure Pass for parking. RESERVATIONS; Contact LEADER: DAVE MELTON, dmelton61@yahoo.com, 760-408-2456, or CO-LEADER: DAVID HOLTEGAARD, 909-881-1329, d10olie@aol.com

BIG BEAR GROUP

FEB 11-13 (SUN-TUE) 8:30 AM JOSHUA TREE CAR CAMP

Join us for Sunday and Monday nights car camp at Sheep Pass Group Campground, site G02. We will hike, explore, relax and share our favorite campground cooking both nights. Campsite is reserved. COST: \$10 per night per participant for site, any extra will go to Los Serranos group. As of this writeup date, entrance fee is \$25 park per carload or National Parks pass is accepted. Jan 1 the fee may increase to \$70 per carload. RESERVATIONS: Contact leader for more info and to sign up. LEADER: MARY ANN RUIZ, 909-815-9379, ruizmaryann@gmail.com

LOS SERRANOS GROUP

FEBRUARY 12 – FEBRUARY 18 read "LIARILITY WAIVER" preceding these listin

Please read "LIABILITY WAIVER" preceding these listings (Also, refer to Weekly Recurring Outings and Activities)

FEB 12 (MON) 7:00 PM MOUNTAINS GROUP MEETING

Monthly program meeting. No meeting in August or December. PLACE: St. Richard's Episcopal Church, 28708 Highway 18, Sky Forest. INFO: DAVE BARRIE, (909) 337-0313.

MOUNTAINS GROUP

Continued on Page 10 >>>

FEB 13 (TUE) 9:00 AM OLIVE MTN HIKE

Enjoy the view from Olive Mountain with a moderate to difficult 4-mile round trip hike. Elevation gain of about 1,000 ft. We start promptly at 4:30 p.m. BRING: water, flashlight, sturdy shoes, snack. MEET: from Highway 60 in Moreno Valley, exit Perris Rd., go north 1 mile, turn right on Kalmia, go ½ mile and turn left on Kitching. Park at the end of the road on Kitching. Rain cancels. INFO & LEADER: EILEEN O'BRIEN (951) 616-9739.

MORENO VALLEY GROUP

FEB 13 (TUE) 7:00 PM CHAPTER CONSERVATION COMMITTEE MEETING

Monthly meeting or conference call. Take part in working on important conservation issues. Please participate: we need your help! INFO: KIM FLOYD, Conservation Chair, kimffloyd@fastmail.fm (760) 249-5385. **CHAPTER**

FEB 14 (WED) 6:30 PM BIG BEAR GROUP EXCOM MEETING
The meeting place rotates. CONTACT: ELLEN KESLER, 909-585-1062, jcricket47@yahoo.com BIG BEAR GROUP

FEB 14 (WED) 7:00 PM MOJAVE GROUP MEETING

Monthly meeting except for July & August. PLACE: Sterling Inn, Regency Room, 17738 Francesca, Victorville. (One block north of Bear Valley Rd. on Ridgecrest.) Enter on Ridgecrest side of the building. INFO: SUSAN STUEBER, susanquintin. stueber@gmail.com

MOJAVE GROUP

FEB 15 (THU) 9:00 AM BEAR FLATS HIKE

The Bear Canyon Trail to Bear Flats, also known as Old Baldy Trail, offers some of the finest scenery in the San Gabriels. This moderate hike has an elevation gain of 1,260' and a 3.6 R/T mileage. Only a very small section of this trail is flat. BRING: water, layered clothing, sturdy boots and hiking sticks. Rain cancels. Please call to confirm by 5:00 PM FEB 14. LEADER: JEFF WARHOL 909-985-7686 or e-mail jmwandjjw@hotmail.com

LOS SERRANOS GROUP

FEB 17 (SAT) 9:00 AM HIGHWAY 173 HIKE

This 5-mile hike is rated as moderate. The inward journey is a lengthy but steady elevation gain. The views above Lower Deep Creek and Deep Creek are stunning. BRING water, a snack, suitable footwear and layered clothing. MEET at the Victor Valley Museum, Apple Valley Road, Apple Valley by 9 am. LEADER: NORMAN BOSSOM, 760-912-3725, coachnorm@yahoo.com

MOJAVE GROUP

FEB 17 (SAT) 9:30 AM BOX SPRINGS TOWERS & THE "M" HIKE

Moderate 5 to 6-mile round trip hike to the "M" via the Spring Trail. Approx. 400 ft. elevation gain. BRING: water and sturdy shoes. MEET: from 60 fwy in Moreno Valley go north on Pigeon Pass Rd about 4 miles where road veers left and turns into Box Springs Mountain Road (mostly dirt). In 1.2 miles reach the parking area on the right. COST: Parking fee \$5. Rain cancels. INFO & LEADER: BEATRIZ VINDIOLA, (562) 713-4470, bgonz002@ucr.edu

MORENO VALLEY GROUP

HIKE

FEBRUARY 19 – FEBRUARY 25

Please read "LIABILITY WAIVER" preceding these listings (Also, refer to Weekly Recurring Outings and Activities)

FEB 20 (TUE) 7:00 PM LOS SERRANOS GROUP MEETING

Monthly except July & August. Please join us for an informative program. PLACE: Goldy B. Lewis Center, Central Park, 11200 Baseline Rd., Rancho Cucamonga. INFO: BRIAN ELLIOTT, brianelli@aol.com LOS SERRANOS GROUP

FEB 21 (WED) 8:00 AM JOSHUA TREE QUEEN MINE & EAGLE CLIFFS

This is a repeat of the hike January 27. Please see the write up there. RESERVATIONS: Email LJ FOSTER, eljayeffhiker@yahoo.com or leave message at (951) 845-9440 (voice only).

BIG BEAR GROUP

**FEB 22 (THU) 9:00 AM BONITA FALLS HIK

This will be a short hike up the rocky wash to the 90-foot Bonita Falls in Lytle Creek Canyon. About 3 miles round trip, slight elevation gain. Adventure Pass required at trailhead. BRING: water and a snack; wear sturdy shoes/boots. Rain cancels. MEET: Contact John St. Clair for the meeting place. LEADER: JOHN ST. CLAIR, john@stclairs.us, 909-983-8501.

LOS SERRANOS GROUP

FEB 23 (FRI) 9:00 AM SB MTS, GREEN VALLEY LAKE SNOW SHOE

Join us on a 1-2-mile easy snowshoe excursion. Green Valley Lake has some of the best snow in our local mountains. No experience is necessary – it's not difficult to learn – just another form of hiking. We have a couple of extra pairs of snowshoes on reserve for those who want to try it out but don't have any, so contact the leader ahead of time to reserve them. MEET in Green Valley Lake at the end of Green Valley Lake Road. WEAR layered snow clothing and boots. BRING snacks and water. CALL to check on weather conditions. Not enough snow or inclement weather will cancel. LEADER SANDY ELLIS, 909-867-7115 (no text), fsellis67@gmail.com. CO-LEADER KARLA KELLEMS, 760-405-4311 (text OK), karlakellems@gmail.com

FEB 24 (SAT) 7:30 AM INDIAN CANYONS: WEST FORK TO MURRAY CYN HIKE

On this well-liked hike in the Indian lands south of Palm Springs, we head southwest from the trading post, climbing 2500 ft. alongside a canyon on the trail that goes to Cedar Spring. At a fork we turn north to drop into a green area in the canyon, lateral across the slope, and then descend to the lower end of Murray Canyon, where we may see a little water. Total distance is 10 miles. This is a shuttle hike, on paved roads. COST: Entrance fee of \$9 per person, \$7 for seniors. RATED: Strenuous; experienced hikers only. MEET: At the Starbucks, 682 S. Palm Canyon Dr., Palm Springs, CA 92264. BRING: ten essentials, layered clothing, sun protection, lunch, 3-liters of water. RESERVATIONS: Contact LEADER DAVE MELTON, (760) 408-2456, dmelton61@yahoo.com

BIG BEAR GROUP

**FEB 24 (SAT) 9:00 AM SITTON PEAK HIKE

Join me on a 10 mile RT moderate/difficult hike to Sitton Peak. There is 2150' of elevation gain/loss and a 1/4-mile scramble to reach the peak. Although the peak stands only 3,273' it has a commanding 360-degree view, which includes views of the ocean on a clear day. WEAR: dress in layers, BRING plenty of water, lunch and sunscreen. MEET at the parking lot across from The Ortega Oaks Candy Store, 34040 Ortega Hwy. Lake Elsinore, CA 92530. A wilderness pass in required for cars parked in the lot and are available at sporting goods stores. For more information or to register please contact me. I will send a more detailed description to everyone that registers. Rain cancels. LEADER BOB AUDIBERT, bob.takeahike1@gmail.com, (951)302-1059. SANTA MARGARITA GROUP

FEB 24 (SAT) 9:00 AM HIGHWAY 173 PACIFIC CREST TRAIL HIKE

This 6-mile hike along the Pacific Crest Trail is rated as moderate because part of our journey is off trail. The views across the historic Summit Valley are stunning. BRING water, a snack, suitable footwear and layered clothing. MEET: Victor Valley Museum, Apple Valley Road, Apple Valley by 9am. LEADER: NORMAN BOSSOM, 760-912-3725, coachnorm@yahoo.com MOJAVE GROUP

FEB 24 (SAT) 9:30 AM LA QUINTA COVE TRAIL

Moderate 6.5-mile RT exploratory hike along a wash and hills along desert mountains to Lake Cahuilla and back. 548' elevation gain. BRING: water, sunscreen, hat, snack, sturdy shoes, camera. MEET: Intersate 10 east to La Quinta, exit Washington St. turn R on Eisenhower, R on Avenida Bermudas until it becomes Calle Tecate to dirt parking lot or call for carpool arrangements. Opportunity for lunch afterward. RSVP by 8 p.m. Feb 23 INFO & LEADER: CHRISTINA TORRES (951) 318-7503, cmt.teck@gmail.com

MORENO VALLEY GROUP

FEB 25 (SUN) 8:00 AM CR&HT SEG #3: JUNIPER FLATS TO TWIN TANKS HIKE

The third Segment of the California Riding and Hiking Trail patch program will begin at Juniper Flats on Keys View Road. This 11.9-mile section is the longest section of the CR&HT, gaining 353' and losing 793'. After shuttling, we head east leaving the Lost Horse Valley as we ascend a pass at mile three. Continuing east we descend into the open desert and begin an easy climb crossing the Geology Tour road. Next, we skirt the Jumbo Rocks area descending 593' over 4.4 miles to Twin Tanks. RATED: Moderate. MEET: Oasis Visitor Center parking lot, 74485 National Park Drive, Twentynine Palms 92277. BRING: ten essentials, layered clothing, sun protection, lunch, and 3-liters of water. RESERVATIONS: Contact LEADER DAVE NEUMANN, 208-892-3001, idmtman@gmail.com

BIG BEAR GROUP

FEBRUARY 26 – MARCH 4

Please read "LIABILITY WAIVER" preceding these listings (Also, refer to Weekly Recurring Outings and Activities)

FEB 26 – MAR 1 (MON-THU) DEATH VALLEY TOUR TOUR

The trip will begin in Shoshone near Death Valley at noon for a tour of the historic community and then primitive camping in the area. The next day we will go to China Ranch and hike in Amargosa Canyon. The third day we will drive through the heart of Death Valley visiting scenic sites and hiking some of the beautiful canyons. We will camp that night in the Furnace Creek area. The last morning, we will hike the dunes and then head home. Details will be available later. RESERVATIONS: contact LEADER CAROL WILEY, desertlily1@verizon.net, call 760-245-8734.

MOJAVE GROUP

FEB 27 (TUE) 9:00 AM SKYLINE LOOP TRAIL – BOX SPRINGS MTN HIKE

Moderate 4-mile hike on Skyline Loop 1. BRING: water, snack, sturdy shoes. MEET: from Highway 60 in Moreno Valley, go north on Pigeon Pass Rd about 4 miles where road veers left and turns into Box Springs Mountain Road (mostly dirt). In 1.2 miles reach the parking area on the right. COST: Parking fee \$5. Rain cancels. INFO and LEADER EILEEN O'BRIEN (951) 616-9739

MORENO VALLEY GROUP

Continued on Page 11 >>>

FEB 27 (TUE) 7:00 PMSAN GORGONIO CHAPTER EXCOMMEETING

Chapter governance meeting. Monthly except for December. PLACE: The meeting is by teleconference. If you wish to participate, contact Mary Ann for instructions. INFO: MARY ANN RUIZ, ruizmaryann@gmail.com, (909) 815-9379.

CHAPTER

FEB 28 (WED) 8:00 AM SUNSET RIDGE TRAVERSE HIKE

This is a moderate but very long hike totaling 16 miles. We will start with Sunset Peak, then continue westward on the service road all along the ridge, past antennas, all the way down, ending in La Verne. This is a 1-way hike requiring a car shuttle. BRING: water, lunch/snacks, sturdy boots, hat, sun screen, layer clothing appropriate for the weather. MEET: Contact leader for carpool arrangements from Upland. RESERVATIONS required no later than 2-24-18. Rain cancels. LEADER: KATHY VIOLA, 909-346-9653, kviola826@gmail.com

LOS SERRANOS GROUP

FEB 28-MAR 4 (WED-SUN) JOSHUA TREE NP IN LATE WINTER **CARCAMP**

Visit Joshua Tree National Park when temperatures are cooler and wild flowers may be blooming. We may explore palm oases, boulder areas, and desert canyons or climb peaks within the park. We have the campsites from noon Wednesday until noon on Sunday. Hikes may require walking over rocky trails and some areas of rock scrambling off trail. Maximum hiking distance is 10 miles with up to 2000 feet of elevation gain. Some vehicle travel on dirt roads may be required. COST: \$30 per person and includes 4 nights of camping. \$20 deposit required to confirm participation. There is an additional Park entrance fee of \$25 per vehicle. We may also take a guided tour of the historic Keys Ranch (\$10 per person extra). Group size limited to 18 people. RESERVATIONS: Email or call leader for reservation information. LEADER: RICH JURICICH, rich.sierraclub@pacbell.net, 916-492-2181. **CNRCC DESERT COMMITTEE**

LOS SERRANOS GROUP EXCOM MAR 1 (THU)

Odd-numbered months only (Jan, Mar, May, Jul, Sep, & Nov). PLACE: For meeting time & place, contact BRIAN ELLIOTT, brianelli@aol.com

LOS SERRANOS GROUP

MAR 2 (FRI) 9:00 AM SB MTS, GREEN VALLEY LAKE SNOW SHOE

Last chance of the season to get your snowshoes on, so join us on a 1-2 mile easy snowshoe excursion. Green Valley Lake has some of the best snow in our local mountains. No experience is necessary – it's not difficult to learn – just another form of hiking. We have a couple of extra pairs of snowshoes on reserve for those who want to try it out, so contact the leader ahead of time to reserve them. MEET in Green Valley Lake at the end of Green Valley Lake Road. WEAR layered snow clothing and boots. BRING snacks and water. CALL to check on weather conditions. Too little snow or inclement weather cancels. LEADER SANDY ELLIS, 909-867-7115 (no text), fsellis67@gmail.com. CO-LEADER KARLA KELLEMS, 760-405-4311 (text OK), karlakellems@gmail.com

MOUNTAINS GROUP

UPCOMING

Please read "LIABILITY WAIVER" preceding these listings (Also, refer to Weekly Recurring Outings and Activities)

MAR 20-23 (TUE-FRI) TOUR OF MOJAVE NATIONAL PRESERVE

The outing will begin on Tuesday at noon at Sunrise Rock campground on Cima Road. That afternoon we will hike Teutonia Peak for scenic views of the area. (3 miles round trip.) The next day we will drive to the Rock House and hike the loop trail (1 mile) and then go the Midhills to camp. Thursday we will hike in the area. Friday we will go to Mitchell Caverns for a tour of the famous caverns at 11:00 am. Details will be available later. RESERVATIONS: contact LEADER CAROL WILEY, desertlily 1@verizon.net, 760-245-8734.

NON-SIERRA CLUB ACTIVITIES

The following activities, meetings and events are not sponsored nor administered by the Sierra Club. The Sierra Club has no information about the planning of these activities and makes no representations or warranties about the quality, safety, supervision, or management of such activities. They are published only as a reader service because they may be of interest to the readers of this publication.

NON-SIERRA CLUB RECURRING WEEKLY & MONTHLY ACTIVITIES

(EVERY MON) 7:00 AM SANTA ROSA PLATEAU **OR NEARBY TRAIL**

HIKE

NON-SIERRA CLUB EVENT VOLKSWALKING IN SO. CALIFORNIA Come walk with Kathy every Monday for a 3-4-mile hike on the beautiful Santa

Rosa Plateau or on another interesting trail nearby. No hikes on Christmas and New Year's Day. Noncompetitive hiking for fun, fitness, and fellowship, Volksmarch is a worldwide movement that started in Germany in the 1960s on air force bases. "Volks" means "people" in German. MEET to carpool at 7:00 AM sharp at Barons Market, 32310 Clinton Keith Road, Wildomar 92595. WEAR sunscreen, a hat and BRING plenty of cold water and a snack. INFO: KATHY BUNDY 951-218-3755. See also the meetup.com page: Volkswalking in So. California Open to Everyone! [MEETS Jan 1, 8, 15, 22, 29, & FEB 5, 12,19, and 26]

(1ST & 3RD FRI) 8:30 PM INTERNATIONAL FOLK DANCE FOLK DANCE

NON-SIERRA CLUB EVENT UC RIVERSIDE FOLK DANCE CLUB

International folk dancing: Greek, Israeli, Serbian, Turkish, etc. This is the same group that used to meet at UCR. Twice monthly: on the 1st & 3rd Fridays. COST: \$3 donation to help pay for the room. PLACE: Highgrove United Methodist Church, 938 W. Center St., Highgrove. DIRECTIONS: Take the Center St. exit from Interstate 215. The church is one half mile east of the freeway on the right. INFO: GAIL SEEKINS (909) 825-4427 lgseekins@sbcglobal.net or LARRY POWELL (909) 864-2309

[MEETS JAN 5, 19, & FEB 2, 16]

(3RD WED) 7:30 PM **AUDUBON SOCIETY MEETING** NON-SIERRA CLUB EVENT SAN BERNARDINO VALLEY **AUDUBON SOCIETY**

PROGRAM: A guest speaker presents an illustrated program on wildlife or natural science. Come early to browse the gift. tables & socialize. The June and December meetings are potluck dinners and start at 6:30 p.m. LOCATION: San Bernardino County Museum, 2024 Orange Tree Lane, Redlands. DIRECTIONS: Exit I10 at California St. INFO: DORI MEYERS, (714) 779-2201.

[MEETS JAN 17 & FEB 21]



Volunteer Opportunity in Yosemite National Park

he Yosemite Conservation Heritage Center (formerly known as LeConte Memorial Lodge) is a National Historic Landmark building that represents the rich heritage of the Sierra Club in Yosemite Valley. The building houses several interpretive displays, a children's nature corner, a wonderful library, art projects and evening programs.

Since 1904 a curator and Sierra Club volunteers have provided information to park visitors. Today the program welcomes over 15,000 visitors to the Sierra Club's spiritual home in Yosemite Valley. Volunteer are currently needed in July, August and September 2018.

Volunteers spend a week from Saturday to Saturday in the park assisting the club's curator Bonnie Gisel, PhD by interacting with park visitors and carrying on the Sierra Club tradition of helping others appreciate and protect our natural environment.

The volunteer workweek consists of up to 25 hours for service in the YCHC with Monday and Tuesday free days to explore Yosemite. This opportunity includes

free admission to Yosemite National Park and free camping in a group campsite; and, is restricted to volunteers only— no family members, friends or pets are permitted. Camping is limited to tents only. Volunteers bring their food and supplies.

Potential volunteers must:

- Be current Sierra Club members
- · Be outgoing and comfortable interacting with park visitors
- · Have visited Yosemite within the

last two years and have current park knowledge

- · Be familiar with current Sierra Club programs and initiatives
- · Be able to stand for up to 3 hours per day

To become a volunteer at YCHC, please contact Bonnie Gisel, Curator, at Bonnie.Gisel@sierraclub.org.



Mark Your Calendars for our Chapter Program on February 6th: "Tejon Ranch: A Biological Treasure"

Presented by Nick Jensen

t the February 6 chapter meeting, Nick Jensen will discuss his research on the ecology and botany of Tejon Ranch, the site of his PhD dissertation research. The meeting starts at 7:30 p.m. at the San Bernardino County Museum, 2024 Orange Tree Lane, Redlands.

Over the past two years working on Tejon Ranch, Nick has made more than 4,000 herbarium collections representing at least one new species, dozens of new

In the past, Tejon Ranch was the focus of a long and bitter fight to preserve its unique flora, fauna, scenic, and recreational attributes. Prior to 2008, Tejon Ranch was closed to scientific

research.
Now, 240,000
acres, nearly
90% of
the ranch,
have been
conserved
under the
Tejon Ranch
Conservancy.



populations of rare species, and countless range extensions.

At 270,000 acres, Tejon Ranch is California's largest contiguous piece of private land. Located primarily in the Tehachapi Mountains of Kern County, Tejon Ranch occupies one of the most interesting and complex ecological areas in the California: the convergence of the San Joaquin Valley, Sierra Nevada, Western Transverse Ranges, and Mojave Desert.

Nick recently was awarded his PhD by Rancho Santa Ana Botanic Garden/Claremont Graduate University. His research interests include biogeography, rare plants, and biodiversity. Nick is also interested in gaining a greater understanding of the threats to California's plants. Prior to his graduate career, Nick served as the Rare Plant Program Director for the California Native Plant Society and has worked as a botanist for the US Forest Service, Chicago Botanic Garden, and the private consulting industry.

Nick also presented his talk on his Tejon Ranch research

at the October 2017 meeting of the Los Serranos Group.



Island Hopping in Channel Islands National Park in 2018

April 8-10; May 6-8; June 10-12; July 15-17; August 19-21; September 23-25; October 21-23

Join us for a 3-day, 3-island, live-aboard tour of the enchanting Channel Islands. Hike wild, windswept trails bordered with blazing wildflowers. Kayak rugged coastlines, Marvel at pristine waters teeming with frolicking seals and sea lions. Train your binoculars on unusual sea and land birds—and an occasional whale. Watch for the highly endangered island fox. Look for reminders of the Chumash people who lived on these islands for thousands of years. Or, just relax at sea. All cruises depart from Santa Barbara. The cost, \$675, includes an assigned bunk and all meals, snacks, and beverages. A ranger/naturalist assigned by the national park will travel with us to help lead hikes, point out items of interest and give evening programs. Kayaking will be overseen by our concessionaire; all hikes will be on trails, class 1 terrain. This trip is a fundraiser to support the Sierra Club political program in California. To reserve space send a \$100 deposit, written to California Sierra Club PAC to Joan Jones Holtz, 11826 The Wye St., El Monte, CA 91732.

For more information contact leaders: Joan Jones Holtz: jholtzhln@aol.com; 626-443-0706 and/or Wayne Vollaire: avollaire1@ gmail.com: 909-327-6825.





	IN NOW D	Vem	bership
			
	want to help safeguard or eck is enclosed.	ur nation's pre	cious natural heritage.
My che	eck is enclosed.		
Name			
Address	S		
City			
State	ZIP		
E-mail		C' CL I	
	k enclosed, made payable to		
	erCard Visa Exp Date . lder Name	/	
			ot tax deductible; they support or
effec	tive, citizen-based advocacy a subscription to Sierra maga:		rts. Your dues include \$7.50 for a or your Chapter newsletter.
	MEMBER	SHIP CATE	GORIES
	INDI	VIDUAL	JOINT
	Introductory\$	515	
	Regular\$	39	\$49
	Supporting\$	75	\$100
	Contributing\$	150	\$175
	Life\$	1,000	\$1,250
	Senior\$	25	\$35
	Student\$	25	\$35
F94	W-1200	Sie	rra Club

P.O. Box 421041

Palm Coast, FL 32142-1041